Sackett Brook Restoration Project

Gayle Tardif-Raser Timothy Liponis 8/10/2013






Canoe Meadows

- 285 acres
- Comprises wetlands, meadows, transitional forests
- Located in the Upper Housatonic ACEC



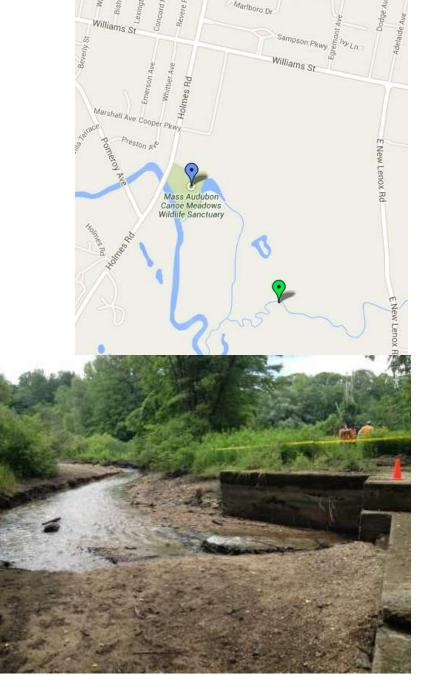




Sackett Brook

- Feeds to the Housatonic River
- Dammed in early 1930s
- Supports fish, mollusks, reptiles, and riparian species



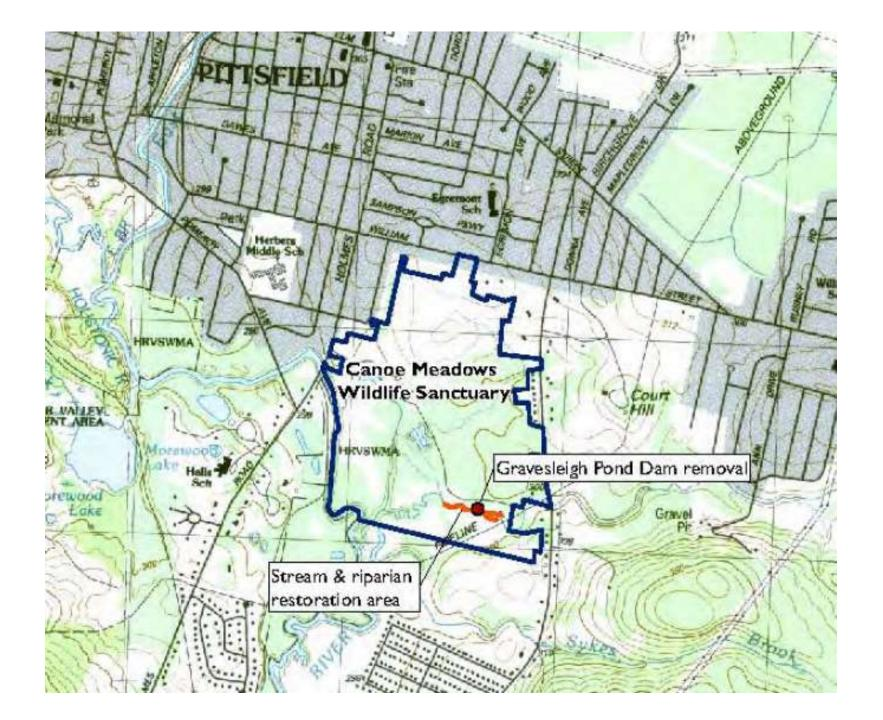


Project Vision

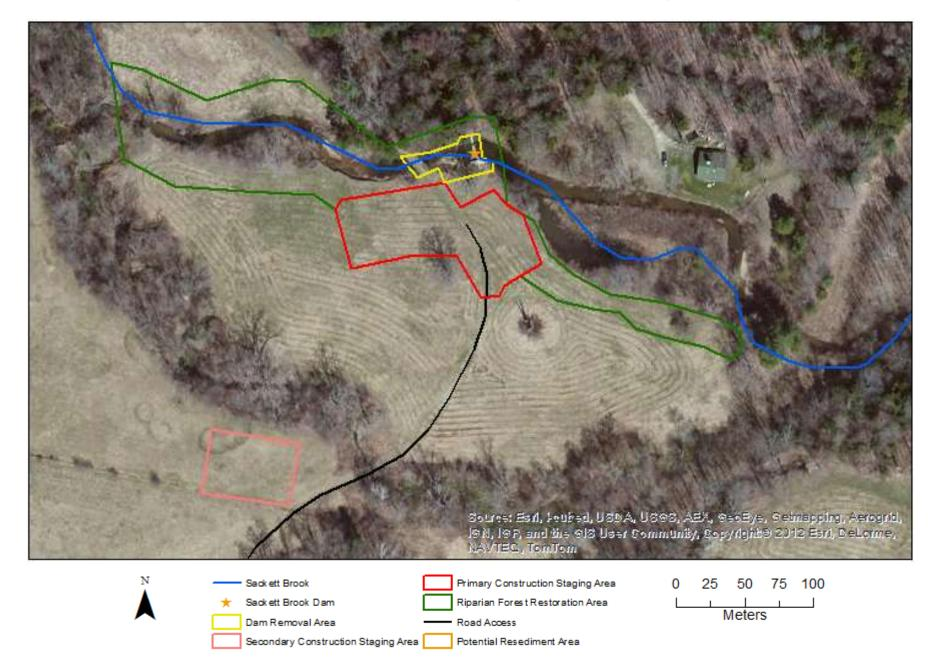
- Removal of Gravesleigh Pond Dam
 - Aquatic resources and habitat restoration
 - Wildlife resources and habitat restoration
- Deconstruction of Sacket Brook Bridge
 - Restricts brook flow
 - Causes bank erosion and channel scouring
- Restoring Riparian Forest
- Environmental Education and Outreach

Why do we care?

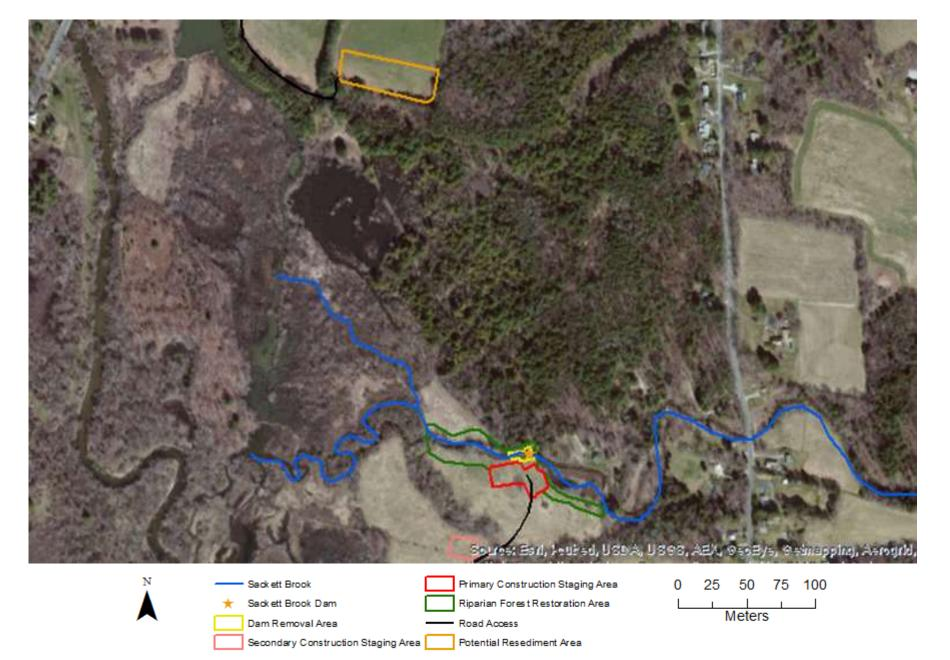
- Gravesleigh Dam is in disrepair
- Dam removal will restore natural brook flow
 - Help facilitate ecological health of waters downstream
- Improve watershed quality for recreational purposes
 - Help sustain Brook Trout populations for fishing
- Riparian restoration provides Wood Turtle habitat



Sackett Brook Restoration Area, Pittsfield, MA



Sackett Brook Restoration Area, Pittsfield, MA



Purpose

- Fulfill the permit required by the Massachusetts Historical Commission
 - Sackett Brook is located in Native American historical region
- Requires archeological assessment



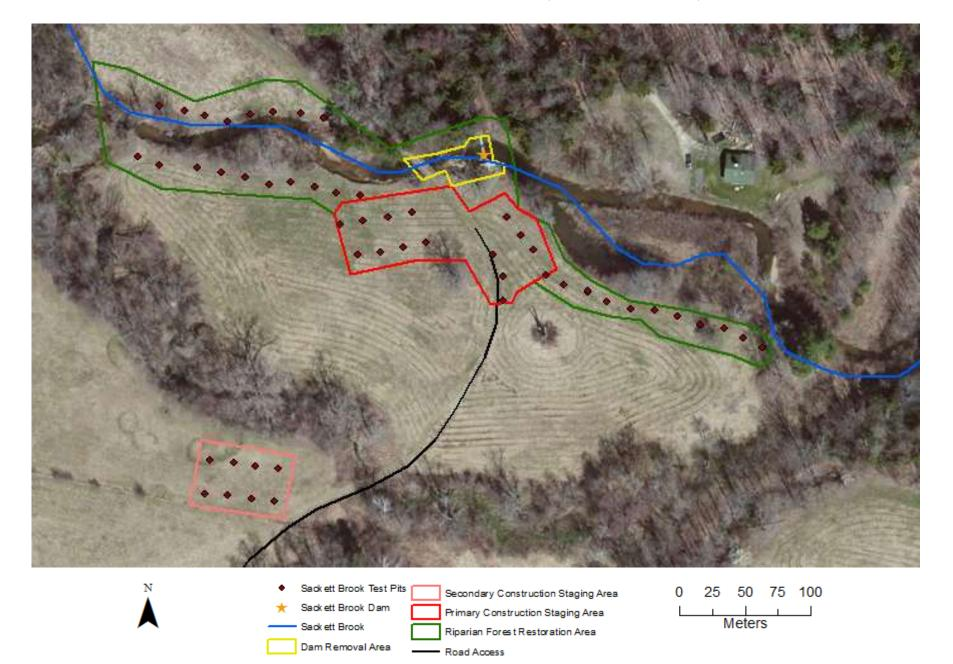


Public Archeology Laboratory (PAL)


- Conducted assessment between 7/8/I3 and 7/I2/I3
- Peter Mair II, Senior Archeologist
- Team (left to right): Melissa
 Wales, Shawn Joy, Amelia
 Bidwell, Michael Duffin



Sackett Brook Restoration Test Pits, Pittsfield, MA



Sackett Brook Resediment Area Test Pits, Pittsfield, MA



Archeological Process

- Land surveying using test pits
 - I. Design transects
 - 2. Dig test pit
 - 3. Sift soil for objects
 - 4. Classify soil
 - 5. Refill test pit
 - 6. Record test pits using GPS































Conclusions and Next Steps

- Support for ecological and recreational activity in Canoe Meadows and Sackett Brook
- Awaiting final report from PAL
- Removal of Gravesleigh Dam
- Deconstruction of Sackett Brook Bridge
- Continuing community and classroom education programs